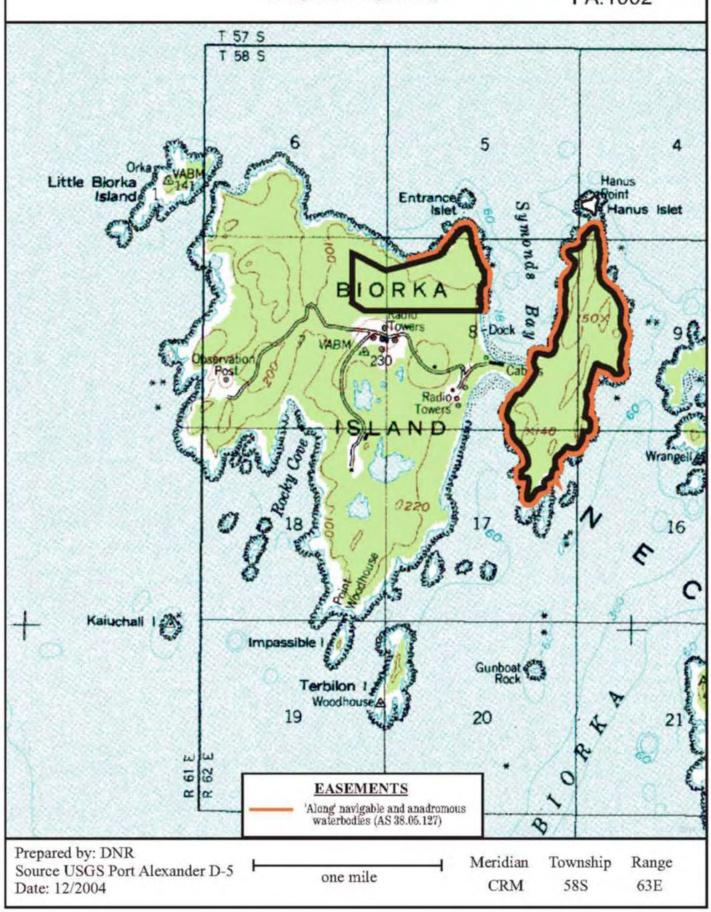
### Auke Weir

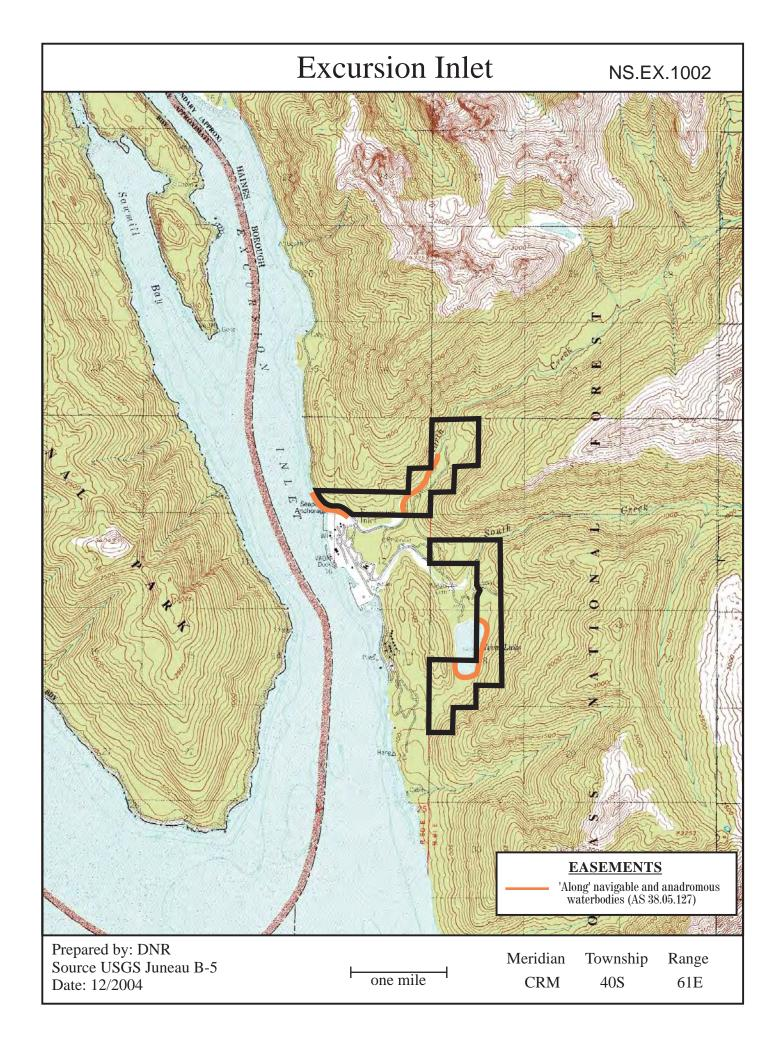
JU.AU.1001

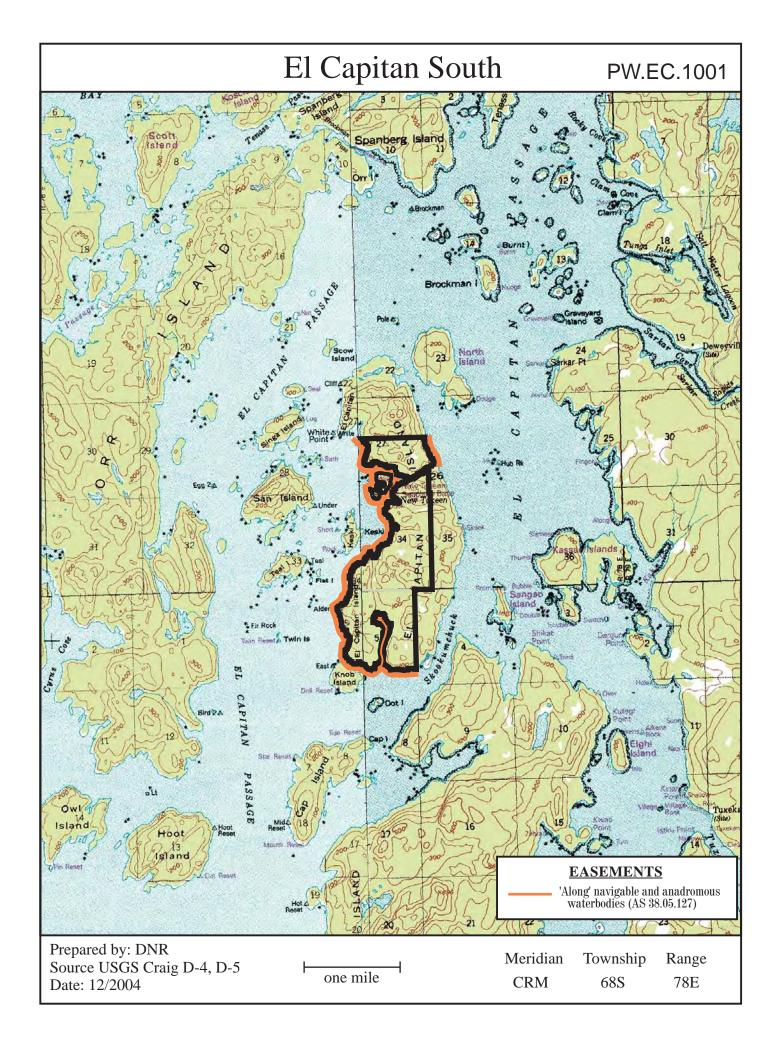


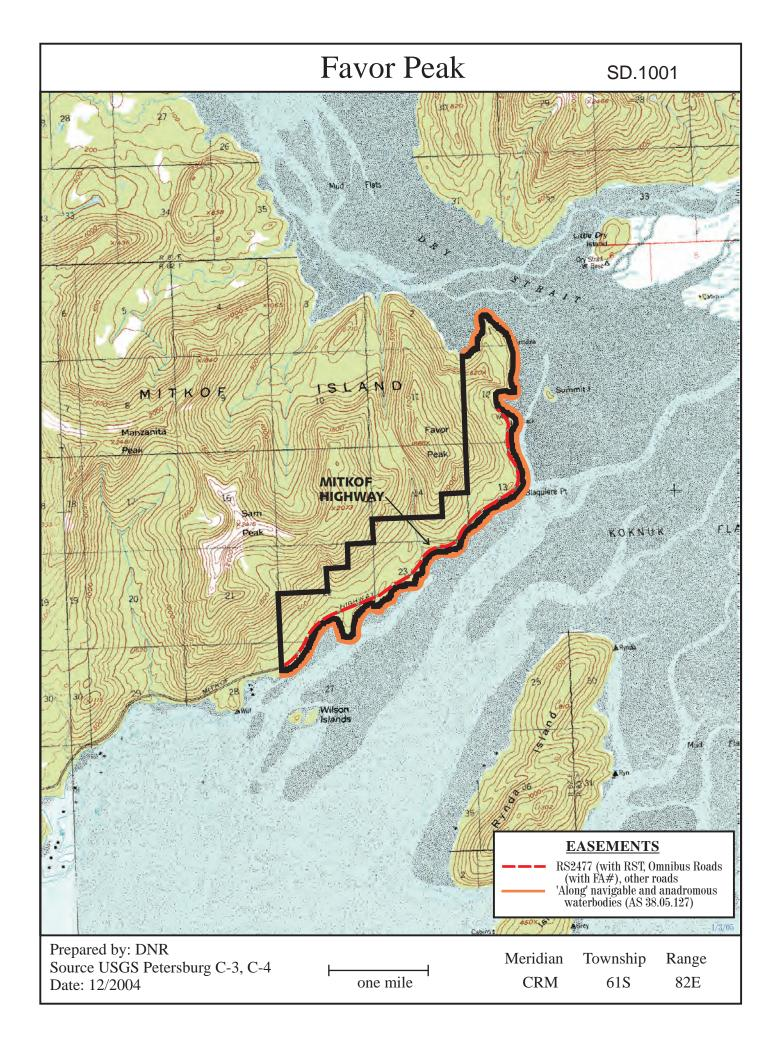
# Biorka Island

PA.1002









# Hook Arm PW.HK.1001 歌品, D Manhattan Arm ape Lookout FORES Bear Mtn

Prepared by: DNR, rhc Source USGS, Craig A-4 Date: 12/2004

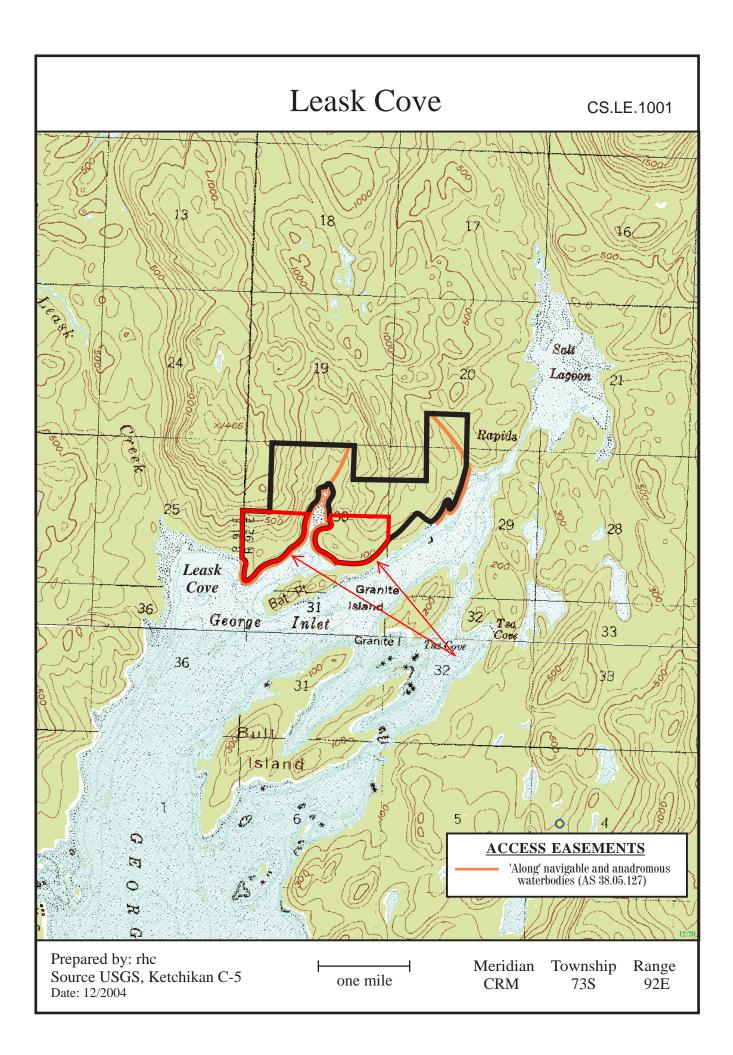
one mile

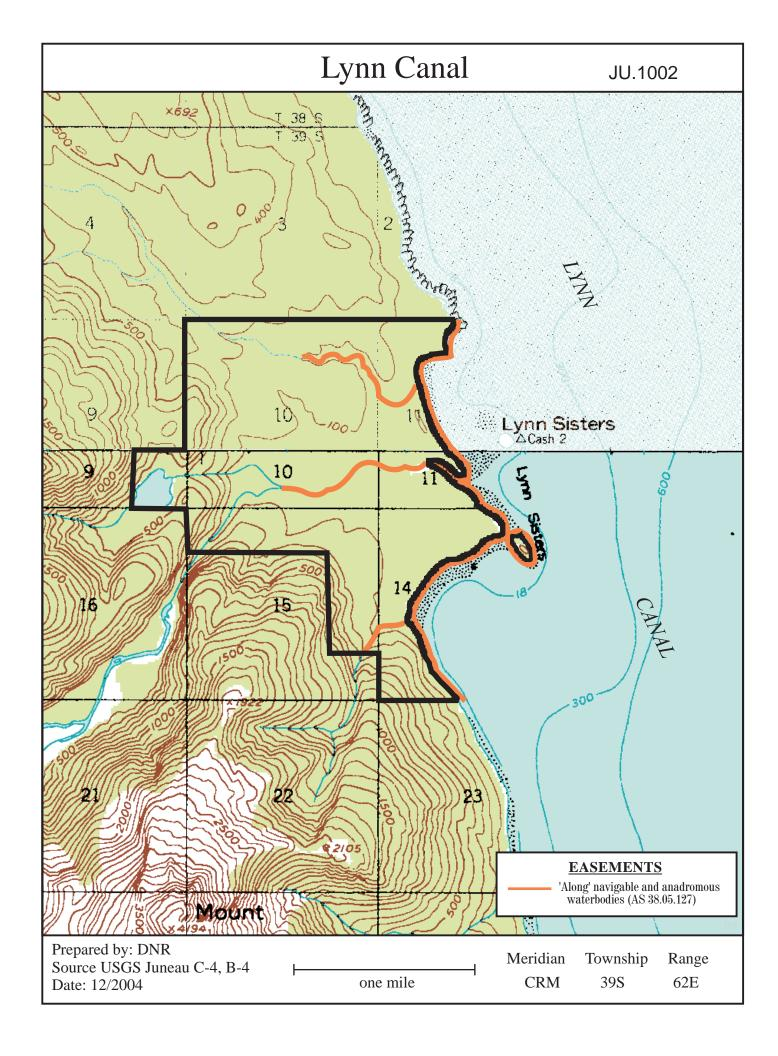
Meridian Township Range CRM 78S 81E

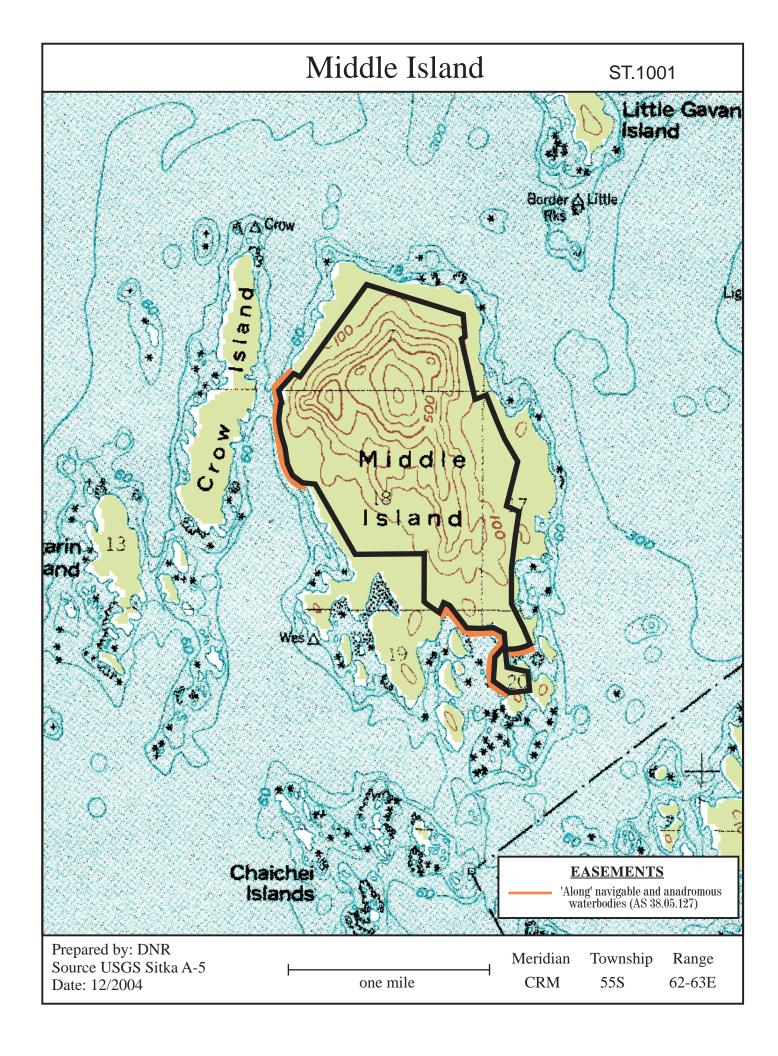
**EASEMENTS** 

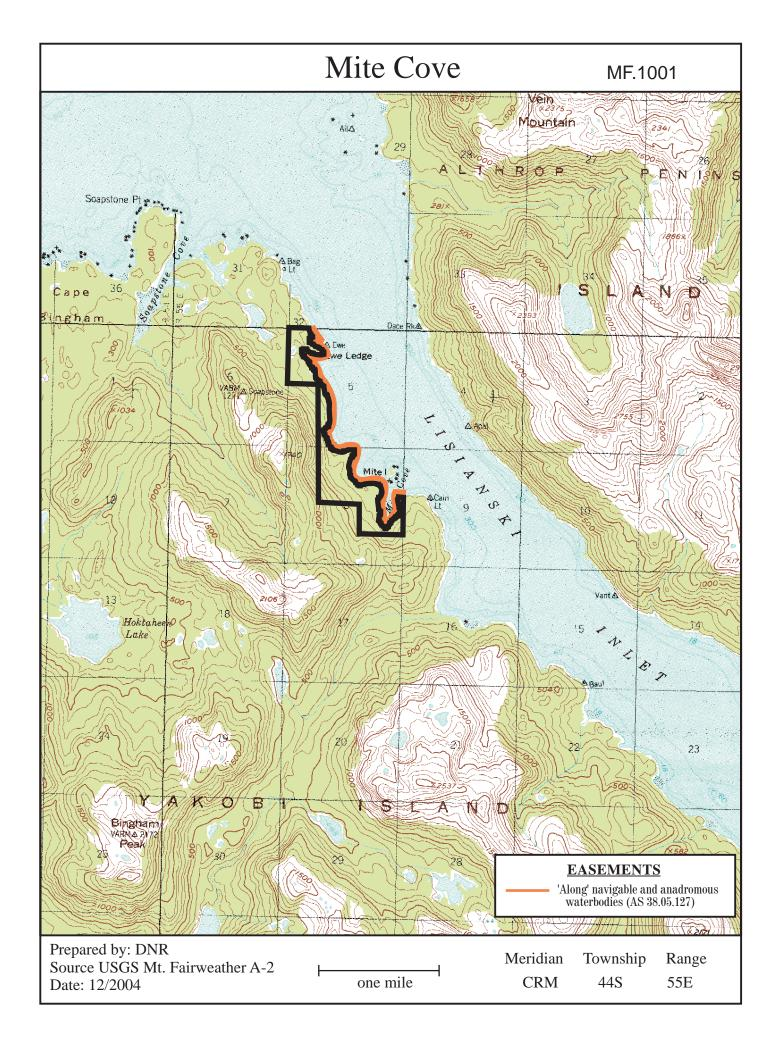
'Along' navigable and anadromous waterbodies (AS 38.05.127)

## Ivanhoe JU.NL.1001 N G Sherman Rock + Prepared by: DNR Source USGS Juneau D-4 Meridian Township Range one mile CRM 34S 62E Date: 12/2004

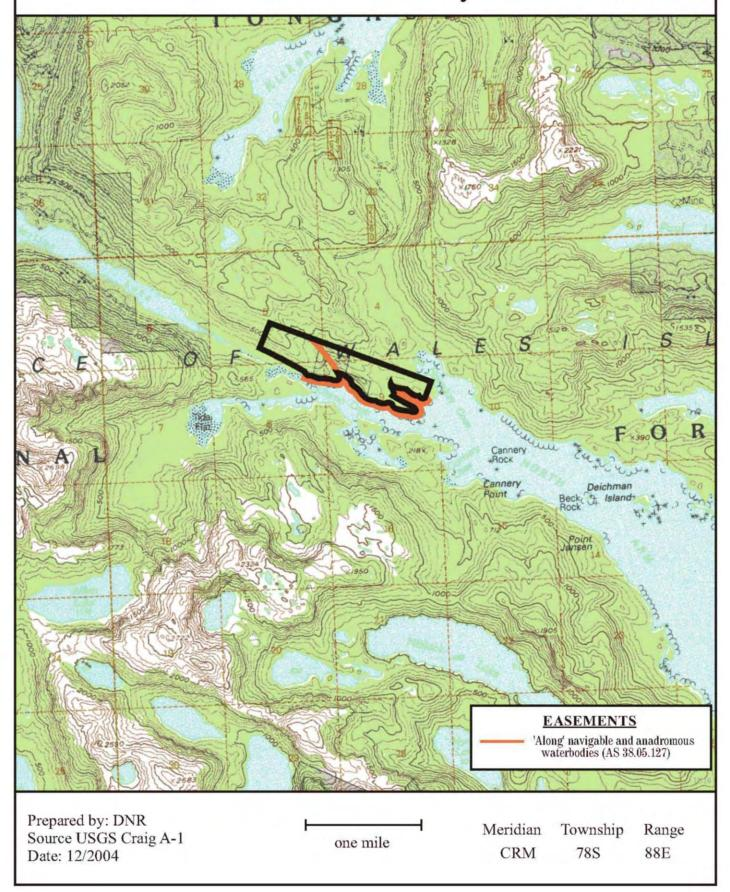






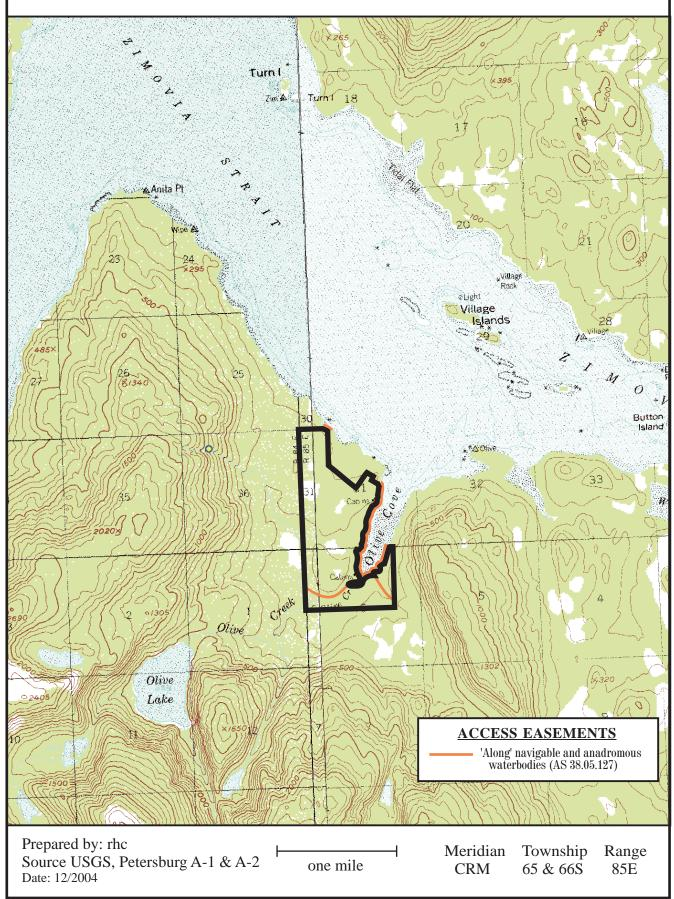


### Moira Sound/Nowiskay Cove PW.MS.1001



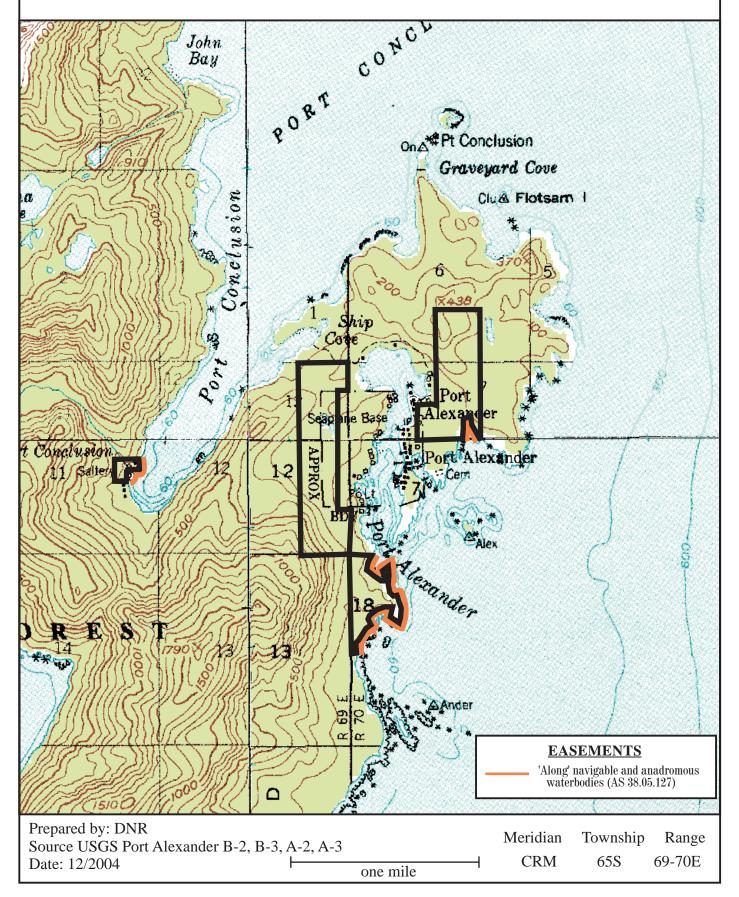
#### Olive Cove

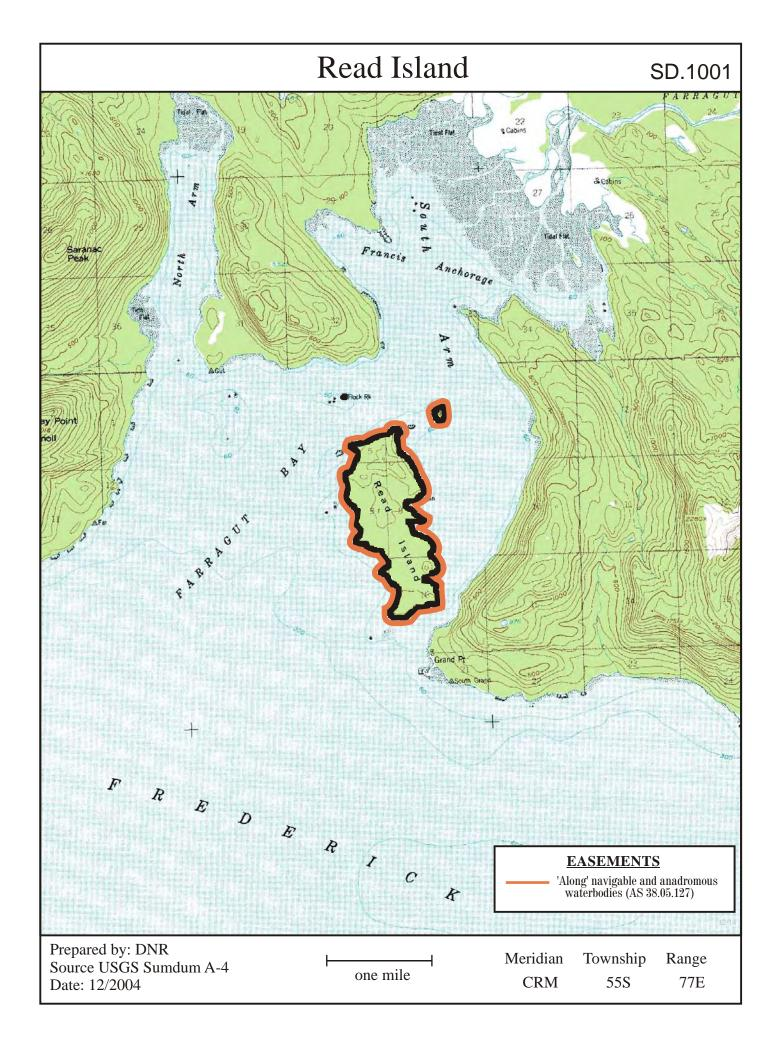
# CS.OV.1001



### Port Alexander & Port Conclusion

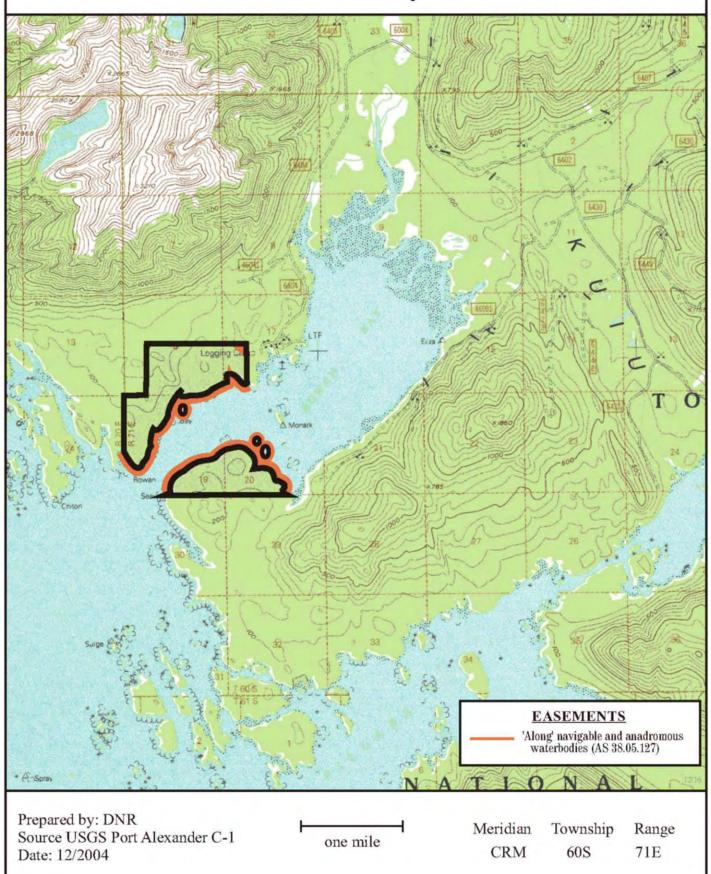
PA.1001





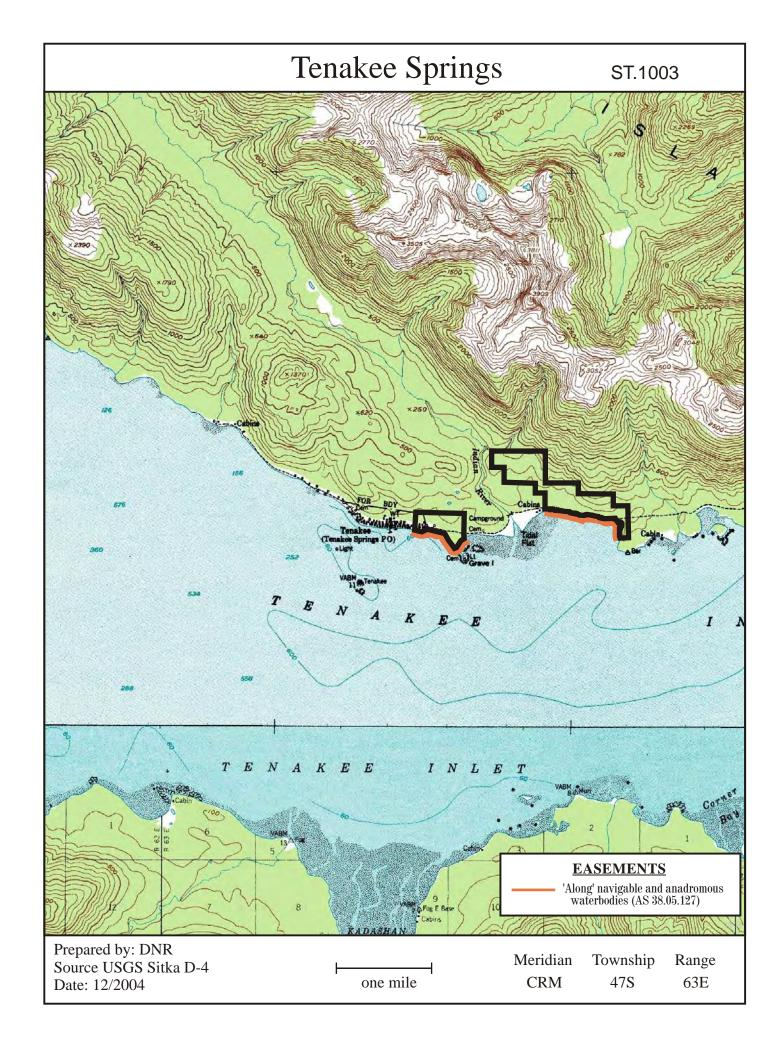
### Rowan Bay

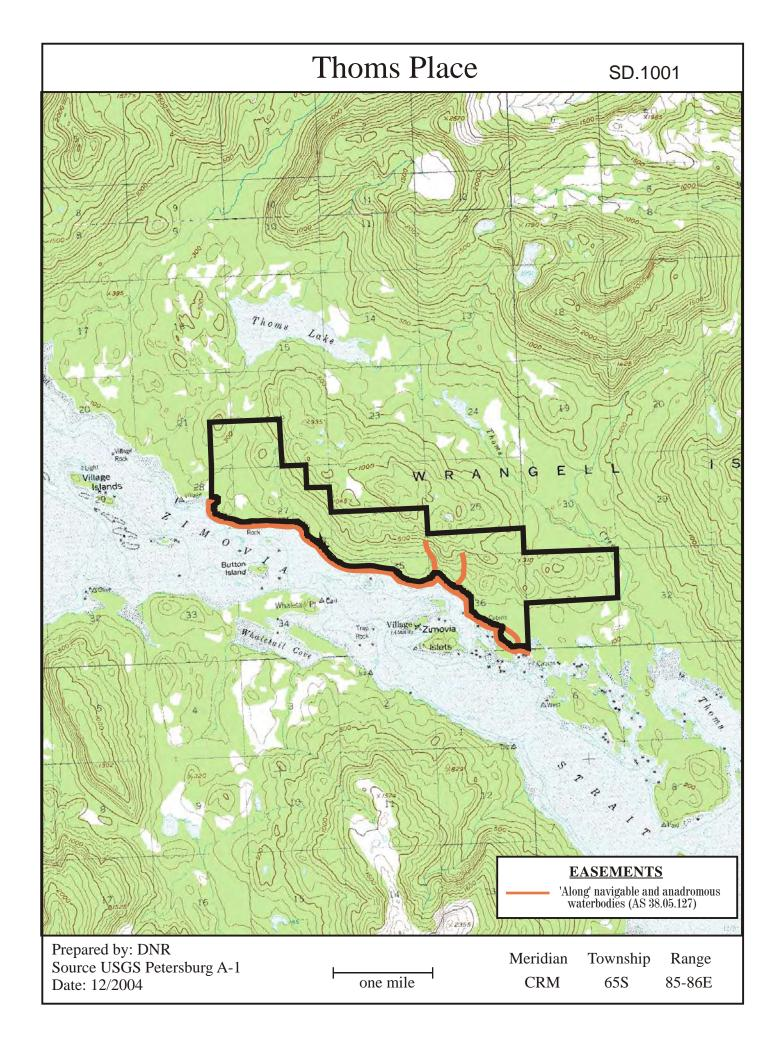
CS.RB.1001





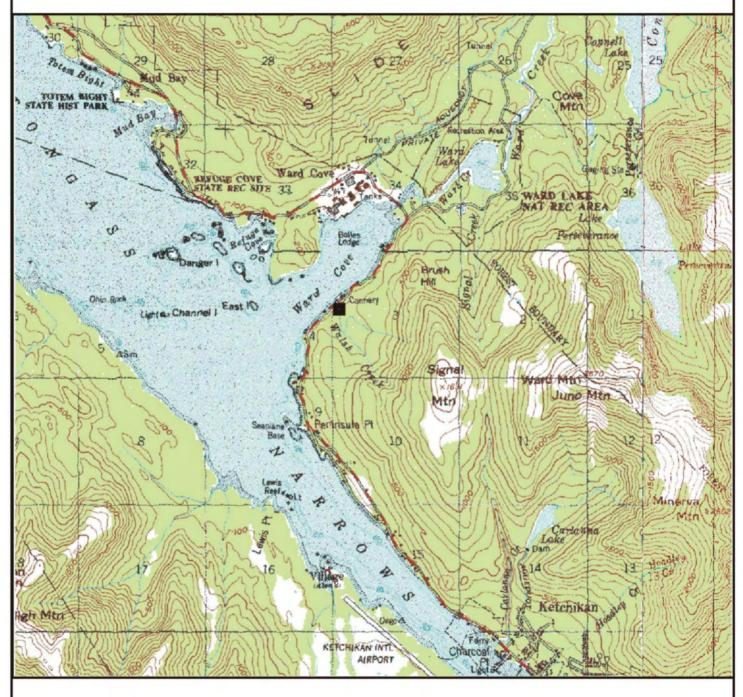
# Sumdum SD.1001 'Along' navigable and anadromous waterbodies (AS 38.0S.127) Prepared by: DNR Source USGS, Sumdum C-5 Meridian Township Range one mile Date: 12/2004 CRM 48S 74E





#### Ward Cove

CS.WC.1001



Prepared by: RHC

Source USGS, Ketchikan B-6

Date: 12/2004

one mile

Meridian CRM Township 75S Range R90E

