#### LAND SURVEY MONUMENT RECORD

	$\mathbf{x}$	AND CORNER RESTORATION
		LAND CORNER REESTABLISHMENT
•		LAND CORNER ESTABLISHMENT (COMPLETE ITEM NO. 5 )
	П	OTHER: EXELAIN

 Description of corner evidence found OR a concise statement of the method used to reestablish the corner:

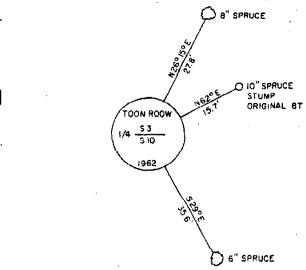
Found original BLM  $3\frac{1}{2}$ " brass cap on  $2\frac{1}{2}$ " dia. I.P. extending  $1\frac{1}{2}$ " above ground and leaning to the southeast. Found rotting stump of 10" spruce with the scribe marks " 3 BT " clearly visible on the side facing the monument at N  $62^{\circ}$ E, 15.7". BLM record is "A spruce, 10 ins. diam., bears N.60°15'E., 24 lks. (15.8') dist., mkd. 1/4 S 3 BT."

3. Description of monument and accessories established to perpetuate the location of the monument.

Plumbed monument on it s base and reset flush with ground and placed a  $2^{\prime\prime\prime}$  x  $4^{\prime\prime\prime}$  red and white witness post 1' south.

Two new bearing trees were balzed, flagged with orange plastic ribbon and a l6d nail was driven 3' above the ground in the right side of the tree facing from the monument (see sketch below)

4. Sketch showing the relative Location of monument and reference points. (use additional sheets if necessary)



SAMPLE

	·
	·
	<b>.</b>
	DATE OF FIELD WORKJuly 17, 198-
	SURVEYOR'S CERTIFICATE
ċ	John Q. Surveyor
6.	REGISTRATION NO. 0000-S DO HEREBY CERTIFY
	THAT I WAS IN RESPONSIBLE CHARGE OF THE SURVEYING WORK DESCRIBED IN THIS RECORD AND
	THAT TO THE BEST OF MY KNOWLEDGE THE INFOR- (Seal & Signature)
	MATION PRESENTED HEREIN IS TRUE AND CORRECT.
	July 24, 1986
	DATE
7.	CORNER DESCRIPTION
	N 1/4 CORNER OF SECTION(S) 10 TOWNSHIP 00 N
	N 1/4 CORNER OF SECTION(S) 10 TOWNSHIP 00 N. , RANGE 00 W. Sevard MERIDIAN, ALASKA.
	SUBDIVISION NAME N/A RECORDER'S PLAT No.
	DATE FILED
	DATE TILED
8.	RECORDING DISTRICT INFORMATION: 9. LOCATION DIAGRAM
•	
	1" : 1 MILE
	• = LOCATION OF MONUMENT
	(DO NOT FILL IN)
	INDEX REF. No. 15 _ V

5. PREPARE A SKETCH SHOWING THE MONUMENTS USED AND MEASUREMENTS MADE TO DETERMINE THE POSITION OF THE MONUMENT BEING ESTABLISHED:

SAMPLE

PAGE 2 OF 2

Appendix C-2

#### LAND SURVEY MONUMENT RECORD

1.	☐ LAND CORNER RESTORATION ☐ LAND CORNER REESTABLISHMENT ☐ LAND CORNER ESTABLISHMENT (COMPLETE ITEM NO. 5 ) ☐ OTHER: Explain
2.	DESCRIPTION OF CORNER EVIDENCE FOUND OR A CONCISE STATEMENT OF THE METHOD USED TO REESTABLISH THE CORNER:  According to Mr. John Jones, who owns and has lived on the property northeast of the corner for past 12 years, the monument and both original bearing trees were destroyed during construction of George Road. The corner was reestablished at mid-point between the N.E. corner of section 10 and the NW corner of Section 10 was adjusted south to secure the latitudinal curve.
3.	DESCRIPTION OF MONUMENT AND ACCESSORIES ESTABLISHED TO PERPETUATE THE LOCATION OF THE MONUMENT.  Set a 2 1/2" brass cap on a 1" x 30" galvanized iron pipe 0.5' below road grade 1' south of north shoulder of George Road. Accessories are blazed and flagged trees as follows:  12" Birch, N40°30'E, 41.6 6" Spruce, N11°15'W, 35.7' 7" Spruce, S1° W, 56.0'  1/4 S3 S10 000-S 1986
4.	Sketch showing the relative location of monument and reference points. (use additional sheets if necessary)  North shoulder of George Road  (\$89°58'00"E BLM)  (\$89°58'00"W BLM)  2640.83'  2640.83'  10 11
•	GEORGE ROAD

SAMPLE

õ.	PREPARE A SKETCH SHOWING THE MONUMENTS USED AND MEASUREMENTS MADE TO DETERMINE THE POSITION OF THE MONUMENT BEING ESTABLISHED:	

	DATE OF FIELD WORK
	SURVEYOR'S CERTIFICATE
6,.	I John Q Surveyor  REGISTRATION NO. 0000-S DO HEREBY CERTIFY THAT I WAS IN RESPONSIBLE CHARGE OF THE SURVEYING WORK DESCRIBED IN THIS RECORD AND THAT TO THE BEST OF MY KNOWLEDGE THE INFOR- MATION PRESENTED HEREIN IS TRUE AND CORRECT.
	DATÉ
7.	CORNER DESCRIPTION
	N 1/4 CORNER OF SECTION(S) 10 TOWNSHIP CON , RANGE COW Seward MERIDIAN, ALASKA.
	SUBDIVISION NAME N/A RECORDER'S PLAT NO.
	DATE FILED
8.	RECORDING DISTRICT INFORMATION: 9. LOCATION DIAGRAM
	1": 1 MILE
	● ■ LOCATION OF MONUMENT
	(DO NOT FILL IN)
	SAMPLE

Appendix D-2

PAGE 2 OF 2

#### LAND SURVEY MONUMENT RECORD

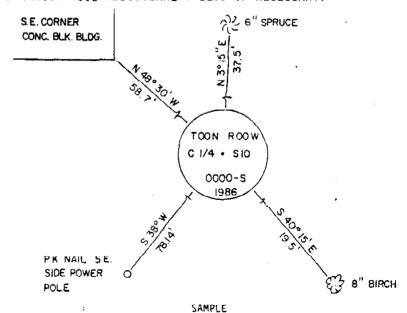
1.		LAND CORNER RESTORATION
		LAND CORNER REESTABLISHMENT
	X	LAND CORNER ESTABLISHMENT (COMPLETE ITEM NO. 5. )
		OTHER: EXPLAIN

2. Description of coaper evidence found OR a concise statement of the methop used to reestablish the corner: . ,

3. Description of monument and accessories established to PERPETUATE THE LOCATION OF THE MONUMENT.

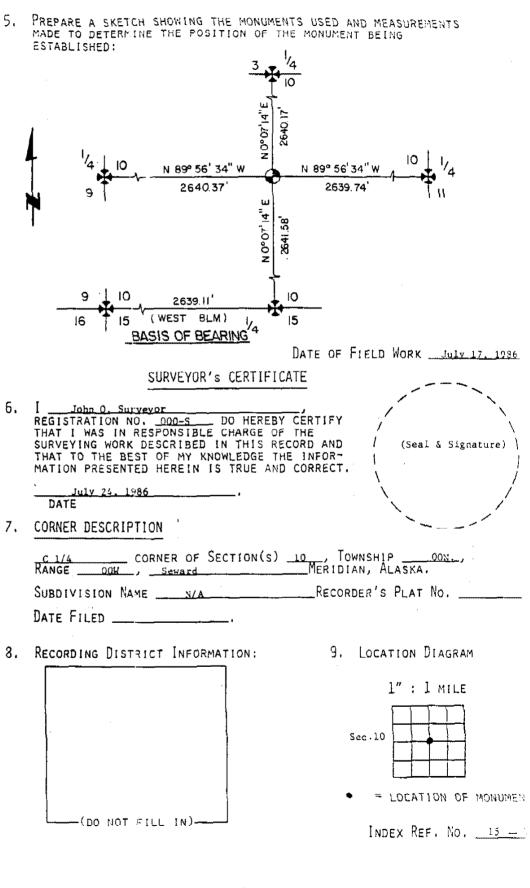
Set a  $3\frac{1}{6}$ " aluminum cap on a 2" x 30" aluminum pipe 0.2 foot above grad, and an orange Carsonite witness post 1 foot east of monument.

4. Sketch showing the relative location of monument and reference points. (use additional sheets if necessary)



Appendix E-1

Page 1 of 1



SAMPLE

Appendix E-2

PAGE 2 OF \_\_2\_\_\_

#### LAND SURVEY MONUMENT RECORD

1		1	ANITO	COMMICO	DECTABATION
Т	u	L	AND .	CORNER .	RESTORATION

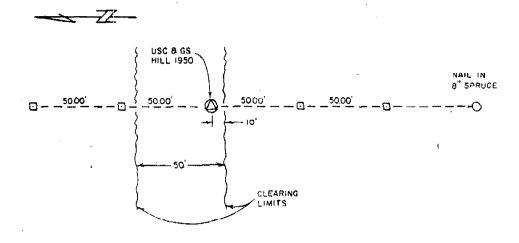
- ☐ LAND CORNER REESTABLISHMENT
- ☐ LAND CORNER ESTABLISHMENT (COMPLETE ITEM NO. 5 )
- X OTHER: EXPLAIN <u>Reference monument prior to removal for construction</u> of George Road.
- 2. Description of corner evidence found OR a concise statement of the method used to reestablish the corner:

Found a standard U.S. Coast and Geodetic Survey bronze triangulation station disk, stamped: "HILL 1950" welded to a copper pipe 0.9' above ground. Reference marks are 2" x 4" stakes extending 1' above ground with a rail in the center. RM No. 1 bears S 86°21'W, 42.55' and RM No. 2 bears N 56°50' E, 25.10'.

3. DESCRIPTION OF MONUMENT AND ACCESSORIES ESTABLISHED TO PERPETUATE THE LOCATION OF THE MONUMENT.

Set  $2'' \times 2''$  wood hubs with tacks outside of the proposed clearing limits.

 Sketch showing the relative location of monument and reference POINTS. (use additional sheets if necessary)



SAMPLE

•	
,	
	·
	DATE OF EVEN HOME THE AREA
	DATE OF FIELD WORK
	SURVEYOR'S CERTIFICATE
6.	John Q. Surveyor REGISTRATION NO. 000-S DO HEREBY CERTIFY
	THAT I WAS IN RESPONSIBLE CHARGE OF THE SURVEYING WORK DESCRIBED IN THIS RECORD AND / (Seal & Signature) \
	THAT TO THE BEST OF MY KNOWLEDGE THE INFOR- MATION PRESENTED HEREIN IS TRUE AND CORRECT.
	July 24, 1986
	DATE
7.	CORNER DESCRIPTION
	"HILL 1950"  USCAGS TRI. STA. CORNER OF SECTION(S) 13 TOWNSHIP OON.  RANGE OOW. UMIAE MERIDIAN, ALASKA.
	SUBDIVISION NAMERECORDER'S PLAT NO
	DATE FILED
8,	RECORDING DISTRICT INFORMATION: 9. LOCATION DIAGRAM
•	2 Control Practical
-	1" : 1 MILE
	Sec. 13
	= LOCATION OF MONUME
	(DO NOT FILL IN) INDEX REF. No. 23 -
	SAMPLE

5. Prepare a sketch showing the monuments used and measurements made to determine the position of the monument being established:

Appendix F-2

PAGE 2 OF \_\_\_\_2\_\_\_